



No. PDMA (SINDH)/(SITREP-20)/2025/6754

July 16<sup>th</sup>, 2025

Period Covered: 25-06-2025 10:00 PM to 16-07-2025 10:00 PM

#### DAILY SITUATION REPORT

#### Rainfall Recorded

(14-07-2025 8:00 PM to 16-07-2025 8:00 PM)

Sr	District	Taluka	Rain fall (mm)
-	-	-	-

Rain (mm) = 10 Rain (mm) >= 11 AND < 30 Rain (mm) >= 30 AND < 60

Source: CM Rainfall Portal.

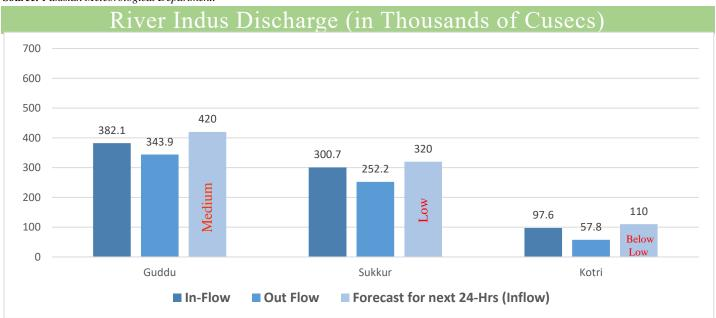
Pakistan Meteorological Department has informed that monsoon currents are continuously penetrating in most parts of the province. Under its influence:

- Thunderstorm/Rain may occur in Dadu district today.
- While, thunderstorm/rain may occur in Tharparkar, Umerkot, Mirpurkhas, Thatta, Sujawal, and Badin districts on 18th July.

Moreover, Pakistan Meteorological Department has issued alert regarding flash flood which is reproduced as under:

Alert: Flash Flooding is expected in hill torrents of DG Khan Division and East Balochistan from 16th (night) to 17th July.

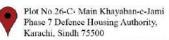
Source: Pakistan Meteorological Department.



Source: Pakistan Meteorological Department - Flood Forecasting Division (FFD) - Bulletin No. B-032/25 Dated 16th July, 2025 12:00 (PST)

#### Causalities and Injuries (Last 24 hours)

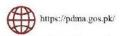
Sr. No.	District		Death	ıs		Remarks
		M	F	C	T	Remai Ks
-	-	-	-	-	•	-
Total		-	-	-	-	-















Sr. No.	District		Injuri	es		Remarks
		M	F	C	T	Remai Ks
01	-	-	-	-	-	-
	Total	-	-	-	-	-

#### Livestock Perished (Last 24 hours)

Sr.	Instrict		Livestock Perished									
No.		Goat	Sheep	Cow	Buffalo	Camel	Other Animal	Total				
01	-	-	-	-	ı	-	-	•				
	Total	-	-	-	-	-	-	-				

## Damage of Infrastructure & Private Properties (Last 24 hours) Houses Damaged

S.no	District	House Damage					
5.110	District	Partial	Full	Total			
01	-	-	-	-			
	Total	-	-	-			

## Roads, Bridges and other Infrastructure Damaged in (Last 24 hours)

			Roads Tracks		Bridge				
S.no	District	Length of road damaged	Nature/extent of damage (fully/ partially washed away / water over flow)	Traffic situation (Alternate route/diversion available)	Number of Bridges	Type of Bridge	Length of Bridge	Nature/Extent of Damage Fully/Partially washed	Traffic of situation (Alternate route/ diversion available)
01	-	-	-	-	-	ı	-	-	-
	Total	0	0	0	0	0	0	0	0

#### Crop Area Damaged in Acres (Last 24 hours) Crop Area Damaged (in Sr. No. **District Nature of Crop** Acres) 01

	Status of Breaches (Last 24 hours)											
Sr. No.	District	Taluka	No. of Breaches	Breach Point / Location	Plugging Status / Immediate Response Remark							
-	-	-	-	-	-	-						
	Total		0									





**Total** 





0



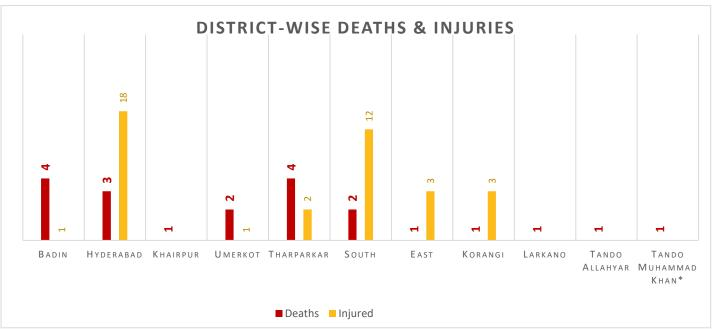


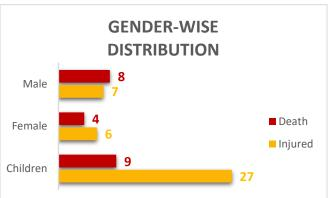
0





#### Cumulative Causalities – Deaths / Injuries (25-06-2025 to 16-07-2025)

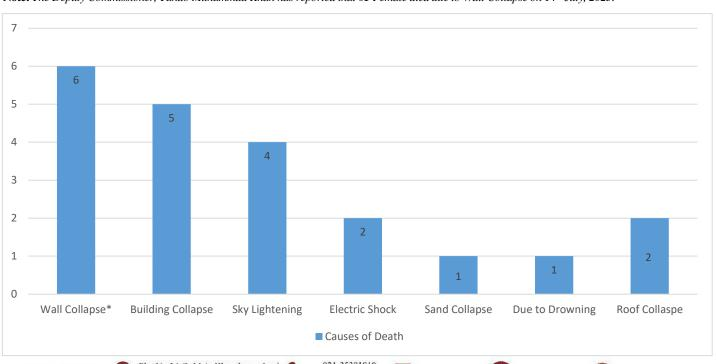




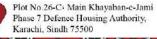


Deaths & Injuries Data Source: Concerned Deputy Commissioners.

Note: The Deputy Commissioner, Tando Muhammad Khan has reported that 01 Female died due to Wall Collapse on 14th July, 2025.



Emergency No: 1736















# Cumulative Livestock Perished (from 25-06-2025 to 16-07-2025)

Sr.			Livestock Perished								
No.	District	Goat	Sheep	Cow	Buffalo	Camel	Other Animal	Total			
01	Tharparkar	60	11	-	-	-	-	71			
02	Mirpurkhas	-	-	-	-	10	-	10			
03	Tando Allahyar	-	-	1	3	-	-	3			
04	Sukkur	1						1			
Total		61	11	0	3	10	0	85			

Source: Concerned Deputy Commissioners

## Cumulative Damages of Infrastructure & Private Properties

(from 25-06-2025 to 16-07-2025)

S ma	District	Doods (Vm)	Duidass		Houses				
S.no	District	Roads (Km)	Bridges	Partial	Full	Total			
01	South	-	-	2	-	2			
02	East	-	-	1	-	1			
03	Hyderabad	-	-	50	33	83			
04	Tando Allahyar*	-	-	1	-	1			
Total		0	0	54	33	87			

#### Cumulative Crop Area Damaged (in Acres)

Sr. No.	District	Nature of Crop	Crop Area Damaged (in Acres)		
01	Hyderabad	Sugar Cane, Paddy & Juwar	150		
		150			


#### Cumulative Status of Breaches

Sr. No.	District	Taluka	No. of Breaches	Breach Point / Location	Plugging Status / Immediate Response
01	Minnyalshaa	Sindhri	1	Doso Mimor Near Phollahdiyon Doulatabad Road Taluka Sindhri	Plugged
	Mirpurkhas	Kot Ghulam Muhammad	1	Puran Dustry Near 24 Mile Taluka KGM	Plugged
02	Sanghar	Shahdadpur	2	Sada Wah Distry near Police Post Shahpur chakar.	Plugged by Irrigation Department.
02	Sanghar		2	Babu Chann Distry Near Village Murad Ali Rind	Plugged with the help of Villagers
03	Hyderabad	Latifabad	1	Deh Lakhi Keti, Tapo Khathar	Breach has been controlled by the Irrigation Dept:
Total			5		-

# Flood Relief Activities Relief Camps Established (Last 24 hours)

Sr.No	District	on d	Population Affected No of Household Affected	Displaced Persons (DPs)				ne	Persons in Relief Camps			
		opulati Affecte		Male	Female	Children	Total	Relief Camps Establish	Male	Female	Children	Total
01	-	-	-	ı	-	-	1	-	1	-	-	-
	Total	-	0	0	0	0	0	-	0	0	0	0

















**Employment of Boats: NTR** 

**Employment of Aviation Assets: NTR** 

## Relief items / machinery / equipment dispatched in Last 24 hours by PDMA Sindh

Sr. No.	District	Item description	Quantity
-	-	-	-
		Total	-

### Relief Camps Established by DDMAs/Deputy Commissioner

		ion ed	sehold	D	isplaced P	ersons (DP	s)	amps	]	Persons	in Relief C	amps
Sr.No	District	Population Affected	No of Household Affected	Male	Female	Children	Total	Relief Camp Established	Male	Female		Total
01	Tando Allahyar	ı	-	-	-	-	-	75	-	-	-	-
02	Tharparkar	-	-	-	-	-	-	101	-	-	-	-
03	Hyderabad	580	-	-	-	-	-	-	-	-	-	-
	Total	580	0	0	0	0	0	176	0	0	0	0

### Cumulative State of Relief Camps (from 25-06-2025 to 16-07-2025)

Sr. No.	District	No. Medical Camps	No. of Persons Treated	Cooked Food					
01	-	-	-	-					
Total		0	0	0					


#### Cumulative State of Rescue Operations by PDMA & DDMA (25-06-2025 to 16-07-2025)

Sr. No.	District	No. Person Transported	No. of Persons Evacuated / Rescued	No. of Animal Transported			
01	-	-	-	-			
Total		0	0	0			

## State of Relief and Rescue Operations by Rescue 1122 (last 24 hours)

Sr. No.	District	Incident Reported (last 24 hours)	No. of Persons Evacuated / Rescued	No. of Person Transported	No. of Animal Transported	Remarks				
01	-	-	=	-	-	=				
	Total	0	0	0	0					


















# Cumulative State of Relief and Rescue Operations by Rescue 1122

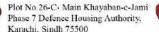
Sr. No.	District	No. of Incident Reported	No. of Persons Evacuated / Rescued	No. of Person Transported	No. of Animal Transported
01	Hyderabad	1	20	20	0
02	Karachi	1	22	22	0
	Total	2	42	42	0

## Cumulative Relief Provided by PDMA Sindh



Sd/-INCHARGE PEOC PDMA SINDH

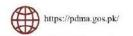












ACCESS SEED





16-July-2025													REI	JEF PRO	VIDED DU	RING MO	NSOON R	AINS 2025	}												W - 11
Division				Karach	i							Hyderaba	d						Larkano				Sukkur		Sha	heed Bena	zirabad	l l	Mirpurkhas		
Item Description	Karachi West	Karachi East	Karachi Central	Karachi South	Malir	Korangi	Keemari	Hyderabad	Matiari	Jamshoro	Dadu	Badin	Thatta	Sujawal	T.M.Khan	T. Allahyar	Shikarpur	Larkano	Kamber Shahdadkot	Jacobabad	Kashmore	Sukkur	Ghotki	Khairpur	Sanghar	SBA	N. Feroz	Tharparkar	Mirpurkhas	Umerkot	Grand Total
															Relief Pro	vided by	PDMA														
De-watering Pump 90 HP Truck Mounted	-	-	-	-	-	-	-	-	-	-	-	-	-	-	-	-	-	-	-	-	-	-	-	-	-	-	-	-	-	-	-
De-watering Pump 40- 50 HP Vehicle Mounted	-	-	-	-	-	-	-	7	-	4	-	-	-	-	-	-	-	-	-	-	-	-	-	-	-	-	-	-	-	-	11
De-watering Pump 40 HP Vehicle Mounted	-	-	-	-	-	-	-	-	-	-	-	-	-	-	-	-	-	-	-	2	-	-	-	-	-	-	-	-	-	-	2
De-watering Pump 30 HP Ground Standing	-	-	-	-	-	-	-	5	-	-	-	-	-	-	-	-	-	-	-	-	-	-	-	-	-	-	-	-	-	-	5
De-watering Pump 32 HP Ground Standing	-	-	-	-	-	-	-	-	-	-	-	-	-	-	-	-	-	-	-	-	-	2	-	-	-	-	-	-	-	-	2
De-watering Pump 24 HP Ground Standing	-	-	-	-	-	-	-	-	2	-	-	-	-	-	-	-	-	-	-	-	-	3	-	-	-	-	-	-	-	-	5
De-watering Pump 16 HP Ground Standing	-	-	-	-	-	-	-	-	3	-	-	-	-	-	-	-	-	-	-	-	-	-	-	-	-	2	-	-	-	-	5
De-watering Pump 6.5 HP Ground Standing	-	-	-	-	-	-	-	-	-	-	-	-	-	-	-	-	-	-	-	-	-	10	-	-	-		-	-	-	-	10
De-watering Pump Jhatta Tractor Mounted	-	-	-	-	-	-	-	-	-	-	-	-	-	-	-	-	-	-	-	3	-	4	-	-	-		-	-	-	-	7
Total	-	-	-	-	-	-	-	12	5	4	-	-	-	-	-	-	-	-	-	5	-	19	-	-	-	2	-	-	-	-	47